# **USGS Highlights Narch 2022**




# New in 2022

- 10289500 Green Creek near Bridgeport, CA
- 10290500 Robinson Creek at Twin Lakes Outlet near Bridgeport, CA
- ⇒ 383023114115302 196 N07 E69 02BABA2 USGS-MX (Hamlin Valley S.)
- ⇒ 380906116050502 173B N03 E52 02DACB2 USGS-MX (S. RR Valley)

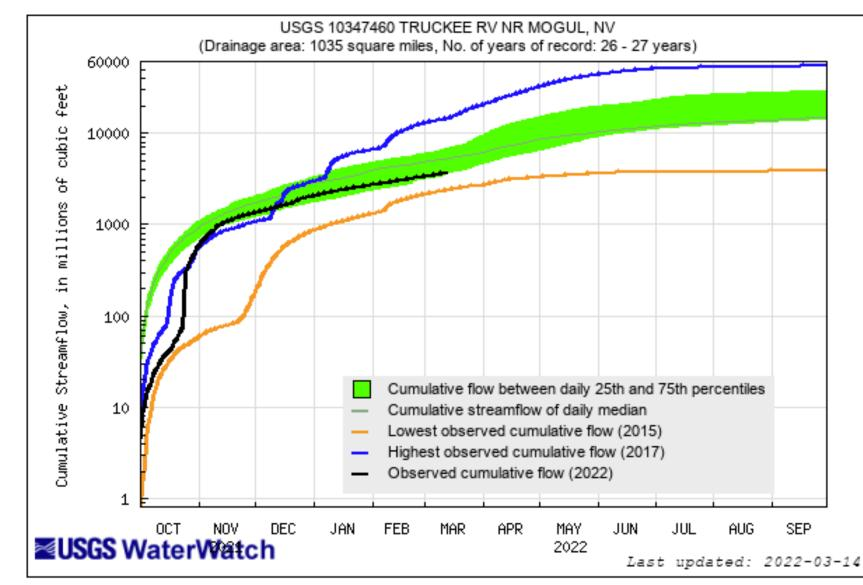
### Coming soon

- 10289000 Virginia Creek near Bridgeport, CA
- 10291500 Buckeye Creek near Bridgeport, CA





## 10347/460 Truekee River near Mogul

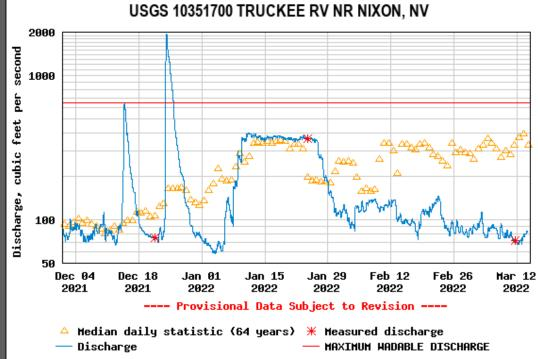


 $\Delta \Delta \Delta \Delta \Delta$ Mar 12 2022

## 10351700 Truekee River near Nixon



### ≊USGS





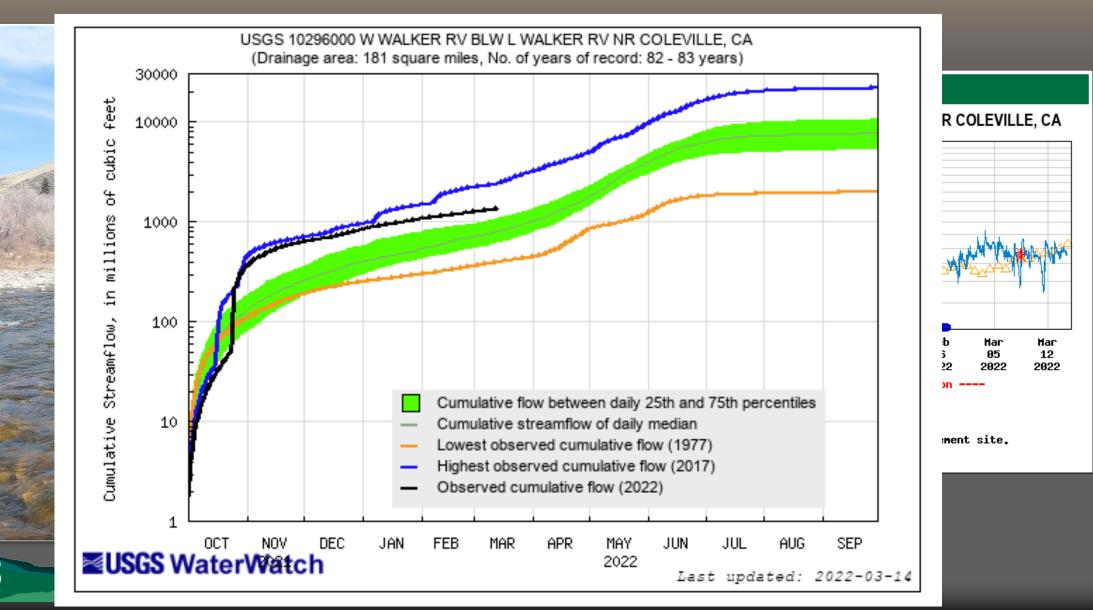
# 10348800 Little Washoe Lake near Steamboat






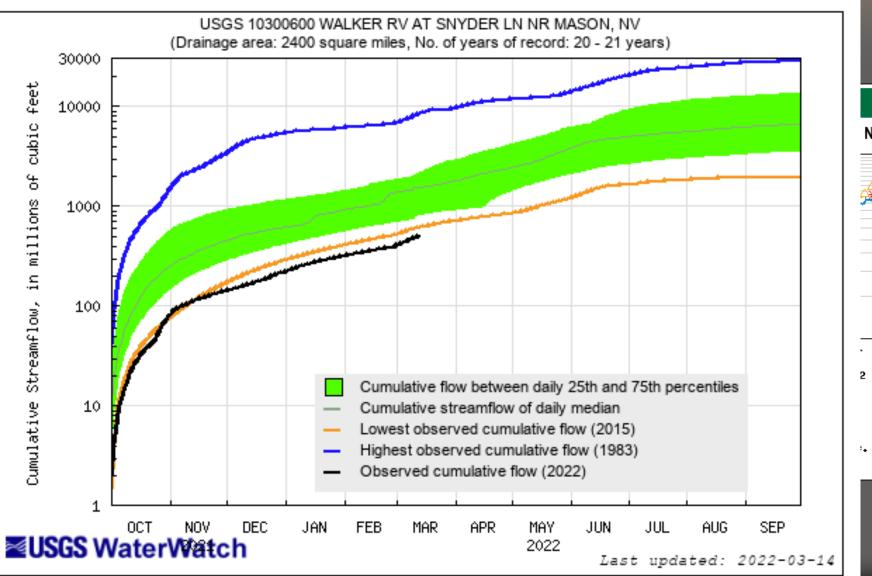


# 10296000 West Walker River below Little Walker



### 10300600 Walker River at Snyder Lane near Mason





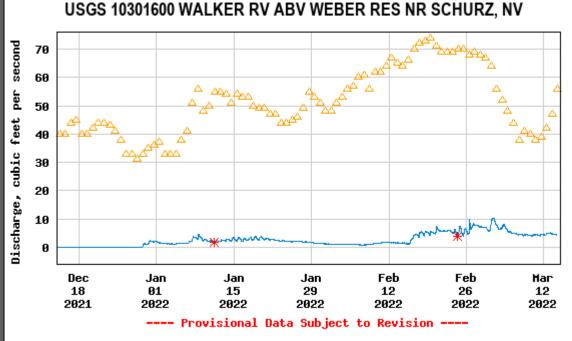
NV

Har 12

2022

# 10301600 Walker River above Weber Reservoir

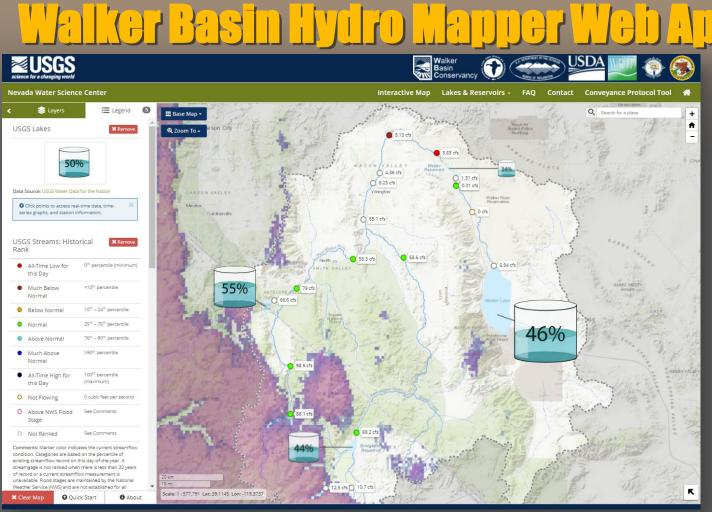
### **≥USGS**



△ Median daily statistic (32 years) 米 Measured discharge — Discharge








Interactive dashboard for current and past hydrologic data in the Walker River Basin

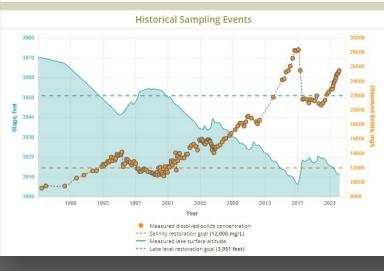
https://webapps.usgs.gov/walkerbasinhydromapper

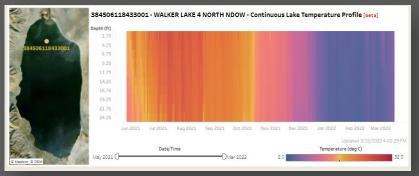


#### **Total Dissolved Solids**

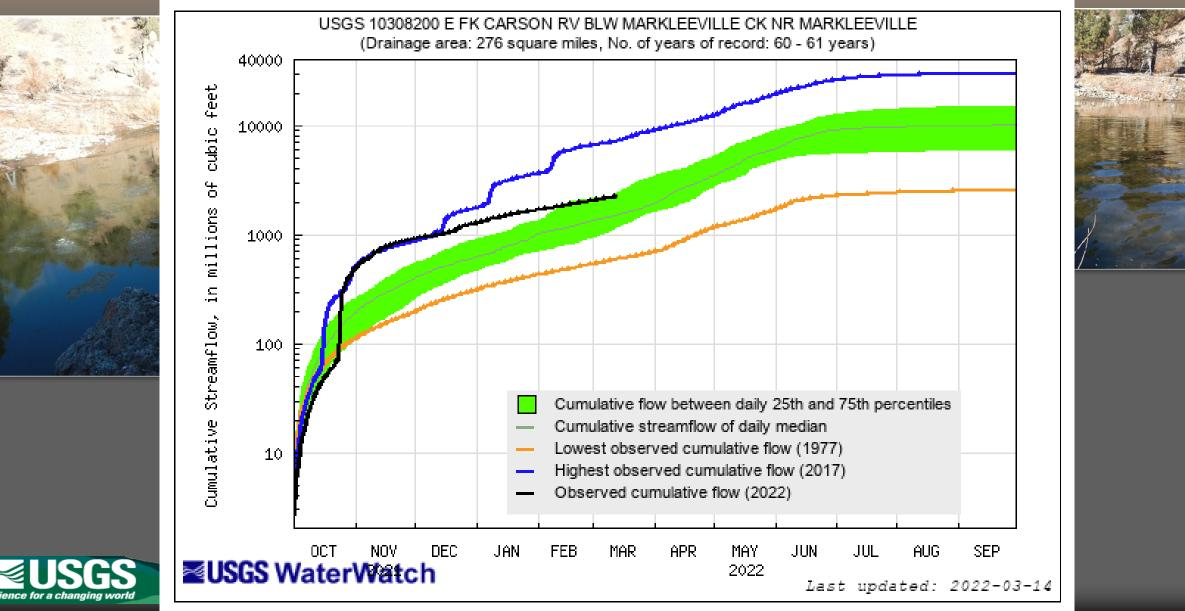
#### Most Recent Sampling Event

mu	Thu Feb 24 2022				
	Measured	Restoration Goal			
Total Dissolved Solids (mg/L)	25,500	12,000			
Stage (feet)	3,911.36	3,951			
Storage (acre-feet)	1,052,000	2,300,000			
Restored Volume (percentage)	45.7	100			





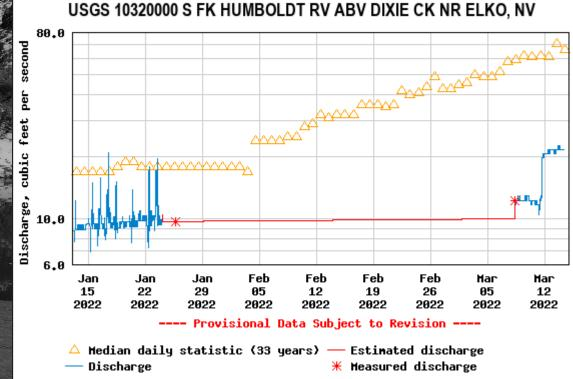
### 10303200 East Fork Carson River below Markleeville Creek



## 10320000 South Fork Humboldt River above Dixie Greek



#### **≊USGS**

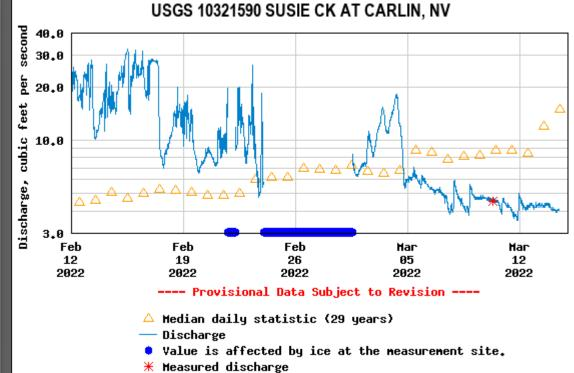




# 10321590 Susie Greekai Garlin

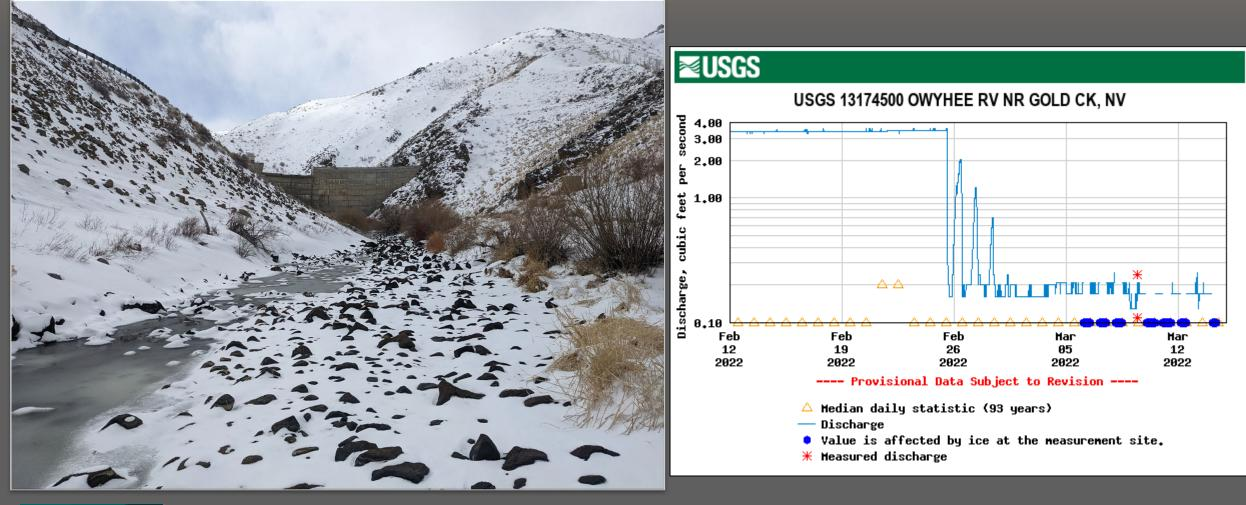


### ≊USGS





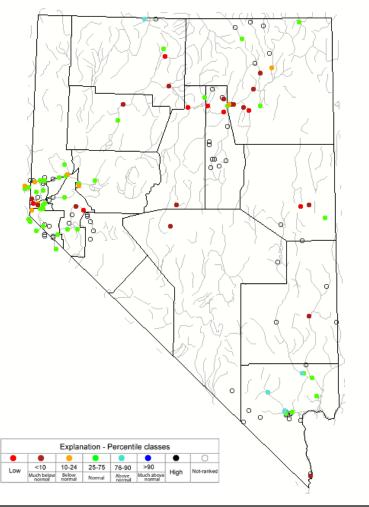
# 13174500 Owyhee Biver near Gold Greek



Science for a changing world

### WaierWaich

#### Wednesday, March 16, 2022 11:30ET



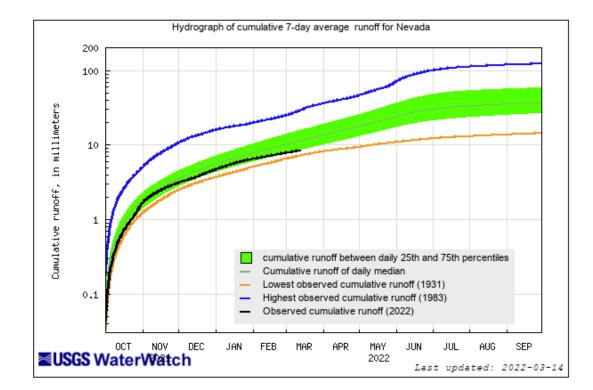


#### USGS Cumulative Area-Based Runoff Hydrograph Builder

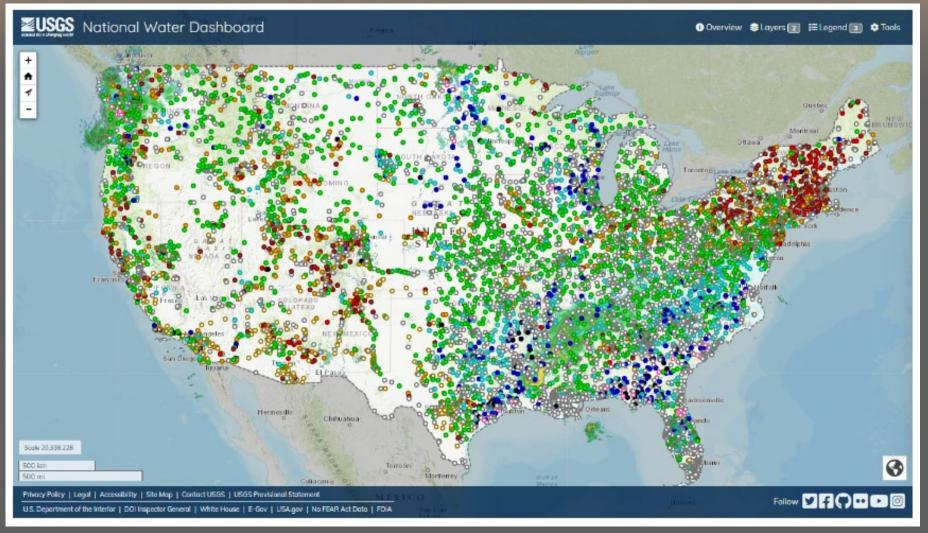
(Warning: It may take several minutes to process)

Sta	State Water Res. Region			Year: Runoff type:		off type:	GO	
Nevada	~			~	2022 🗸	7-	day 💙	
Output: H	ydrograph	~	Y-axis scale:	Log10 🗸	Year Ty	pe:	Water Year	<b>~</b>

#### Area-based runoff may have been computed from mixed regulated and unregulated streamflows



Explanation - Percentile classes								
lowest- 10th percentile	5	10-24	25-75	76-90	95	90th percentile -highest	Runoff	
Much below Normal		Below, normal	Normal	Above normal	Much above normal			



https://dashboard.waterdata.usgs.gov/app/nwd/



# Follow the Nevada WSC social media



@USGS\_Nevada



@USGS\_Nevada



USGSScienceinNevada



http://www.usgs.gov/centers/nv-water



10336500 Pyramid Lake near Nixon February 2022

